# **KSEEB**

**FOR 2021 EXAM** 

# SOCIAL SCIENCE CLASS 10

MAP BASED MCQ's

(MULTIPLE CHOICE QUESTIONS)

As Per New Pattern by the KSEEB

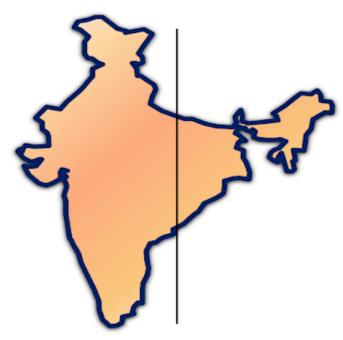
I. Four alternatives are given for each of the following questions / incomplete statements.

Only one of them is correct or most appropriate. Choose the correct alternative and write the complete answer along with its letter of alphabet.

- 1. Name the latitude which passes through the middle of India
  - a) Tropic of cancer
  - b) Tropic of Capricorn
  - c) Arctic circle
  - d) 821/2' degree latitude



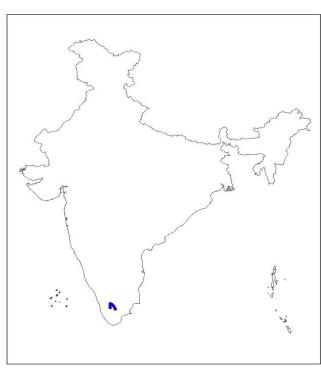
- 2. Observe the India map and identify line which passes through it.
  - a) Tropic of cancer
  - b) Tropic of Capricorn
  - c) Antarctic circle
  - d) 82 1/2 degree east longitude



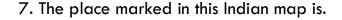
- 3. Identify the marked place in India map
  - a) Indira Point
  - b) K2
  - c) Indiracol
  - d) Kangra
- 4. Name the place marked in the map
  - a) Indiracol
  - b) Port Blair
  - c) Lakshadweep
  - d) Indira Point



- 5. The Place marked in this Indian map is.
  - a) Annaimudi
  - b) Chennai
  - c) Madurai
  - d) Bangalore



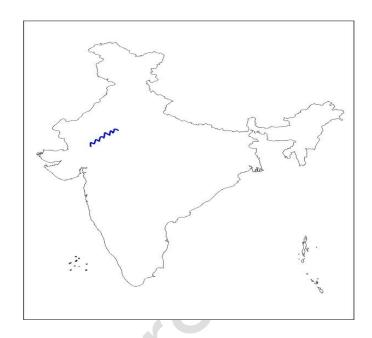
- 6. The ranges marked in this Indian map is.
  - a) Vindhya Ranges
  - b) Aravali Ranges
  - c) Satpura Ranges
  - d) Western Ghats

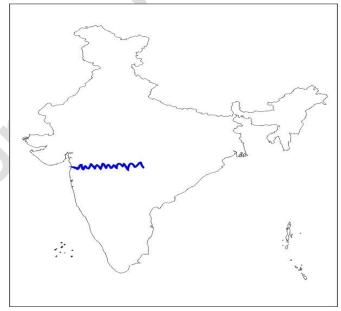


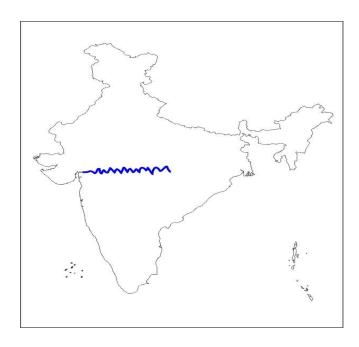
- a) Western ghats
- b) Himalaya
- c) Aravali ranges
- d) Satpura Ranges
- 8. The ranges marked in this Indian map is.



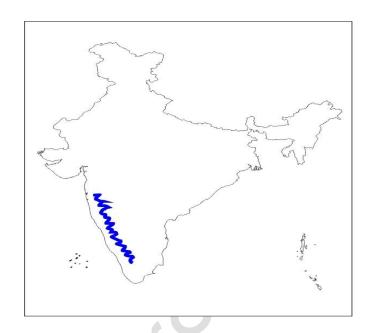
- b) Aravali Ranges
- c) Satpura Ranges
- d) Western Ghats



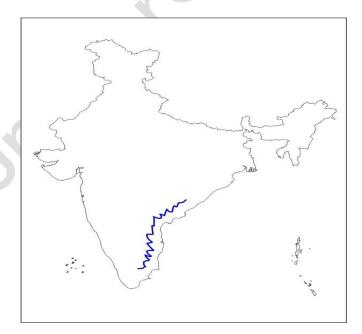




- 9. The ranges marked in this Indian map is.
  - a) Vindhya Ranges
  - b) Eastern Ghats
  - c) Satpura Ranges
  - d) Western Ghats



- 10. The ranges marked in this Indian map is.
  - a) Vindhya Ranges
  - b) Eastern Ghats
  - c) Satpura Ranges
  - d) Western Ghats



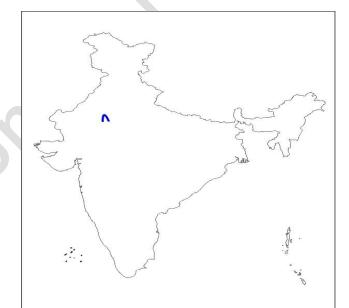
- 11. Tick the right place marked in Indian Map.
  - a) Chotanagpur plateau
  - b) Malva plateau
  - c) Deccan plateau
  - d) middle plateau



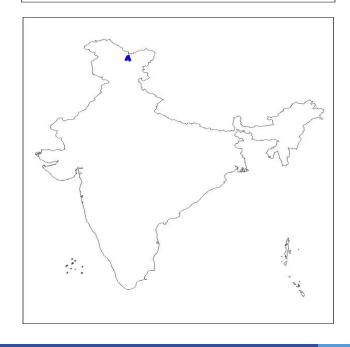
- 12. Tick the right place marked in Indian Map.
  - a) Chotanagpur plateau
  - b) Malva plateau
  - c) Deccan plateau
  - d) middle plateau



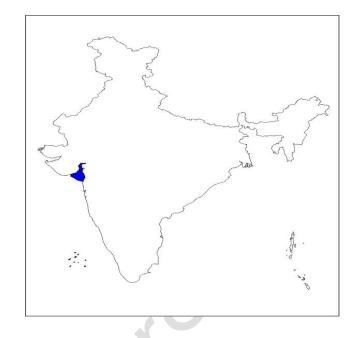
- 13. The right place marked in Indian Map is.
  - a) Dhavalagiri
  - b) Mount Everest
  - c) Gurushikara
  - d) K2



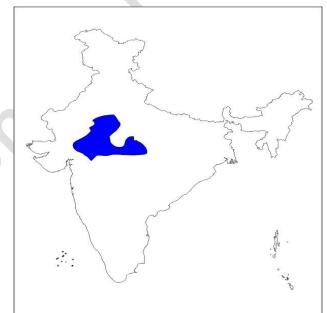
- 14. The right place marked in Indian Map is.
  - a) Dhavalagiri
  - b) Mount Everest
  - c) Gurushikara
  - d) K2



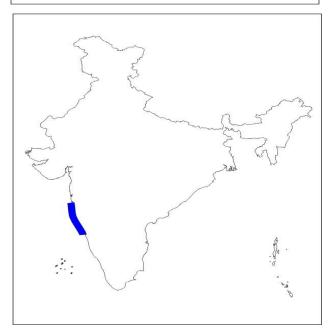
- 15. The right place marked in Indian Map is.
  - a) Gulf of Mannar
  - b) Gulf of Kuch
  - c) Palk Strait
  - d) Gulf of Khambhat



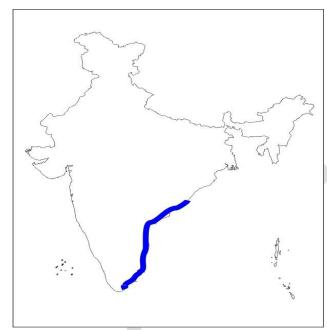
- 16. Tick the right place marked in Indian Map.
  - a) Chotanagpur plateau
  - b) Malva plateau
  - c) Deccan plateau
  - d) middle plateau



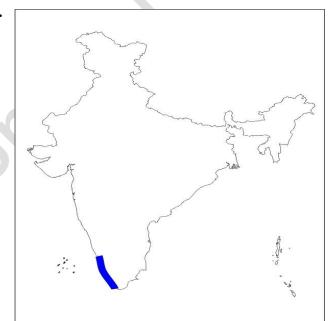
- 17. Tick the right place marked in Indian Map.
  - a) Konkan Coast
  - b) Malbar Coast
  - c) Canara Coast
  - d) Coromandel Coast



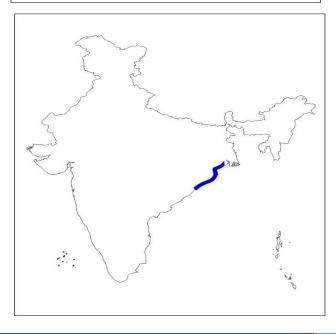
- 18. Tick the right place marked in Indian Map.
  - a) Konkan Coast
  - b) Malbar Coast
  - c) Circar Coast
  - d) Coromandel Coast



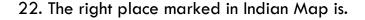
- 19. Tick the right place marked in Indian Map.
  - a) Konkan Coast
  - b) Malbar Coast
  - c) Circar Coast
  - d) Coromandel Coast



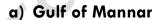
- 20. Tick the right place marked in Indian Map.
  - a) Konkan Coast
  - b) Malbar Coast
  - c) Northern Circar/ Utkal Coast
  - d) Coromandel Coast



- 21. The right place marked in Indian Map is.
  - a) Mullayyanagiri
  - b) Murmakonda
  - c) Neelagiri
  - d) Annaimudi

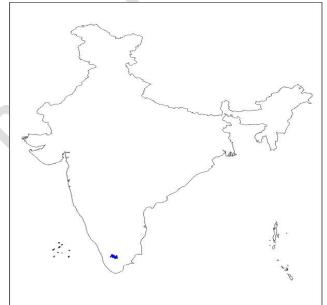


- a) Mullayyanagiri
- b) Murmakonda
- c) Neelagiri
- d) Annaimudi
- 23. The right place marked in Indian Map is.



- b) Gulf of Kuch
- c) Palk Strait
- d) Gulf of Khambhat







- 24. The right place marked in Indian Map is.
  - a) Gulf of Mannar
  - b) Gulf of Kuch
  - c) Palk Strait
  - d) Gulf of Khambhat

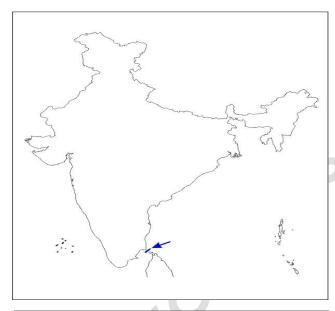


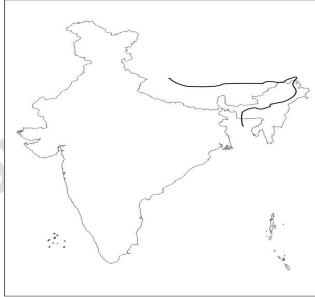


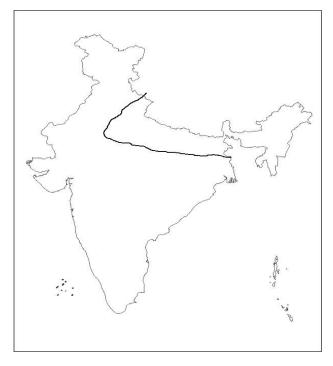
- b) Ganga
- c) Kosi
- d) Mahanadi
- 26. The River marked in this Indian map is.



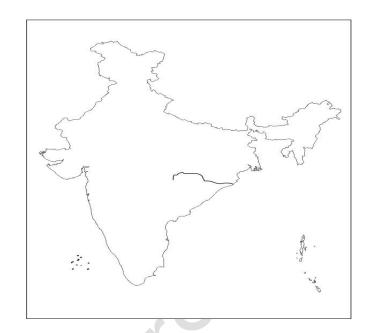
- b) Ganga
- c) Kosi
- d) Mahanadi



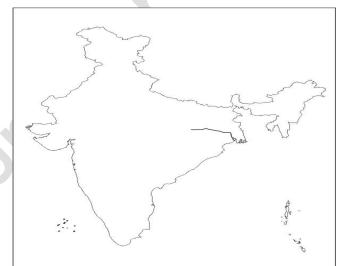




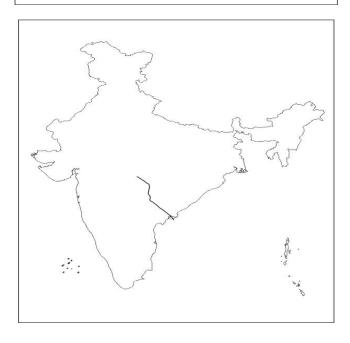
- 27. The River marked in this Indian map is.
  - a) Brahmaputra
  - b) Ganga
  - c) Kosi
  - d) Mahanadi



- 28. The River marked in this Indian map is.
  - a) Damodar
  - b) Brahmaputra
  - c) Mahanadi
  - d) Krishna



- 29. The River marked in this Indian map is.
  - a) Damodar
  - b) Godavari
  - c) Mahanadi
  - d) Krishna



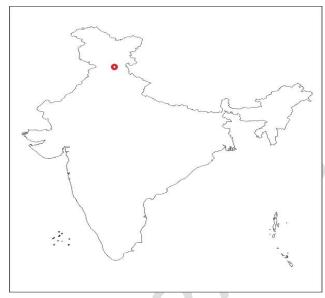
- 30. The place marked in this Indian map.
  - a) Govindasagara
  - b) Godavari
  - c) Pampasagara
  - d) Nagarjunasagara
- 31. The River marked in this Indian map is.

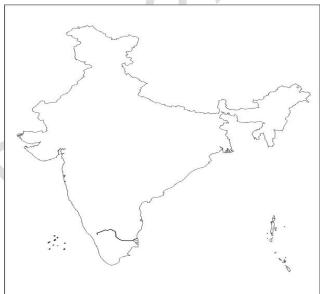


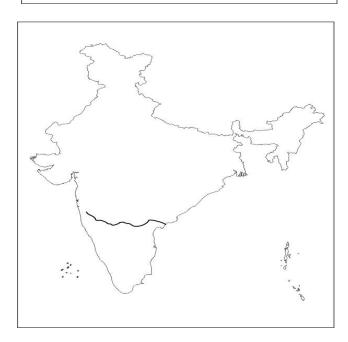
- b) Krishna
- c) Narmada
- d) Godavari
- 32. The River marked in this Indian map is.



- b) Krishna
- c) Narmada
- d) Godavari







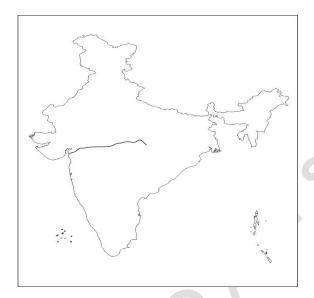
- 33. The River marked in this Indian map is.
  - a) Cauvery
  - b) Krishna
  - c) Narmada
  - d) Godavari
- 34. The place marked in this Indian map.



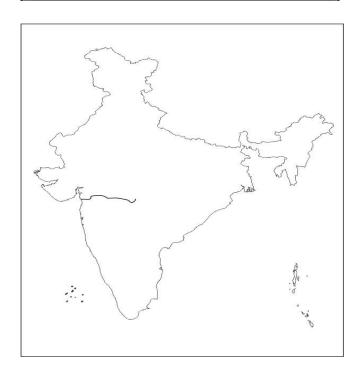
- b) Godavari
- c) Pampasagara
- d) Nagarjunasagara
- 35. The River marked in this Indian map is.



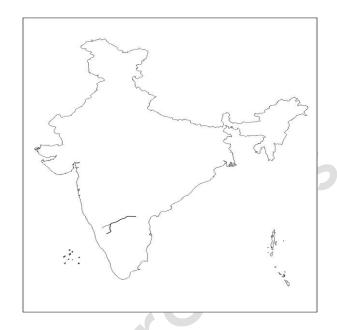
- b) Tapati/Tapi
- c) Tungabadra
- d) Godavari



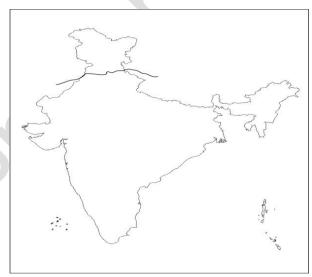




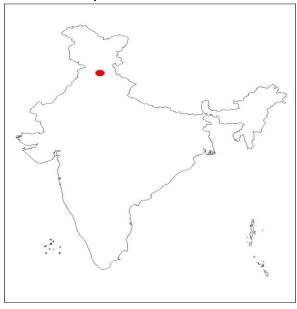
- 36. The River marked in this Indian map is.
  - a) Cauvery
  - b) Tapati
  - c) Tungabadra
  - d) Godavari



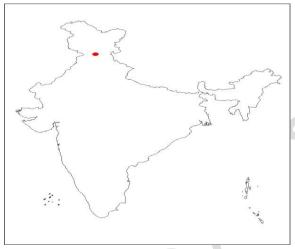
- 37. The River marked in this Indian map is.
  - a) Sutlez
  - b) Sindhu
  - c) Ganga
  - d) Yamuna



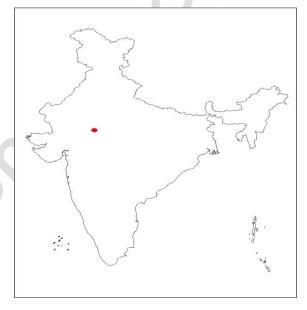
- 38. The 'Multi River Valley Project' marked in this Indian map is.
  - a) Bhakra Nangal
  - b) Kosi
  - c) Hirakud
  - d) Narmada



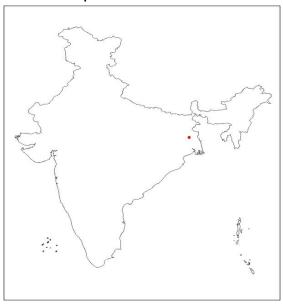
- 39. The 'Multi River Valley Project' marked in this Indian map is.
  - a) Bias
  - b) Chambal
  - c) Kosi
  - d) Hirakud



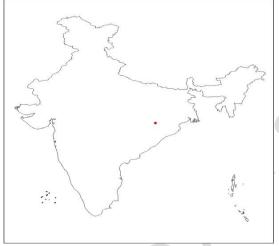
- 40. The 'Multi River Valley Project' marked in this Indian map is.
  - a) Bias
  - b) Chambal
  - c) Kosi
  - d) Hirakud



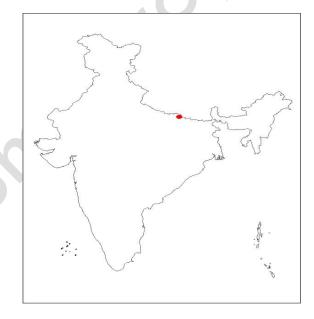
- 41. The 'Multi River Valley Project' marked in this Indian map is.
  - a) Damodar valley
  - b) Chambal
  - c) Kosi
  - d) Hirakud



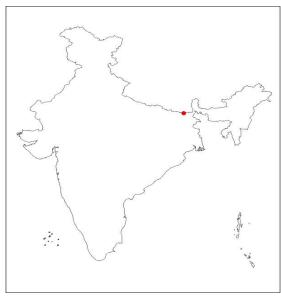
- 42. The 'Multi River Valley Project' marked in this Indian map is.
  - a) Damodar valley
  - b) Chambal
  - c) Kosi
  - d) Hirakud



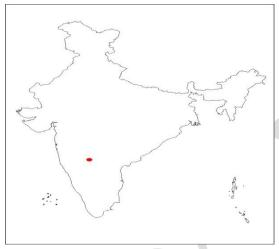
- 43. The 'Multi River Valley Project' marked in this Indian map is.
  - a) Damodar valley
  - b) Chambal
  - c) Gandak
  - d) Hirakud



- 44. The 'Multi River Valley Project' marked in this Indian map is.
  - a) Damodar valley
  - b) Chambal
  - c) Kosi
  - d) Hirakud



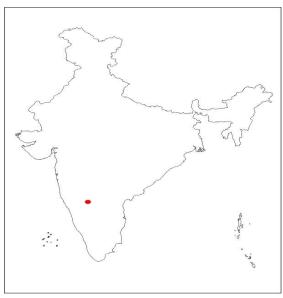
- 45. The 'Multi River Valley Project' marked in this Indian map is.
  - a) Damodar valley
  - b) Nagarjuna
  - c) Krishna Meldande (UKP)
  - d) Hirakud



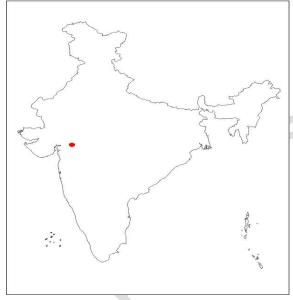
- 46. The 'Multi River Valley Project' marked in this Indian map is.
  - a) Damodar valley
  - b) Nagarjuna
  - c) Krishna Meldande (UKP)
  - d) Tungabadra



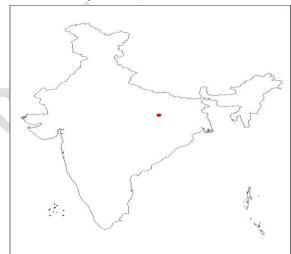
- 47. The 'Multi River Valley Project' marked in this Indian map is.
  - a) Damodar valley
  - b) Nagarjuna
  - c) Krishna Meldande (UKP)
  - d) Tungabadra



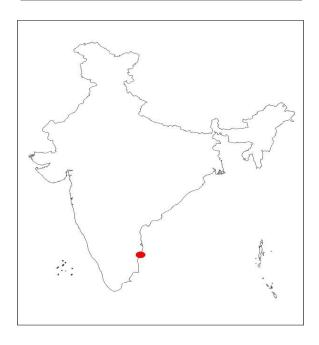
- 48. The 'Multi River Valley Project' marked in this Indian map is.
  - a) Bhakra Nangal
  - b) Narmada
  - c) Tungabadra
  - d) Krishna



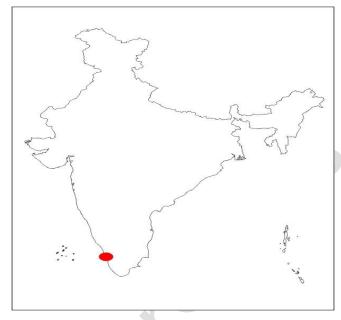
- 49. The 'Multi River Valley Project' marked in this Indian map is.
  - a) Damodar valley
  - b) Chambal
  - c) Gandak
  - d) Rihand



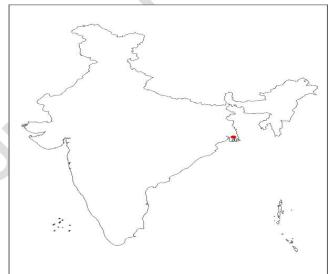
- 50. Name the port which marked in Indian map.
  - a) Chennai
  - b) Kolkatta
  - c) Vishakhapatanam
  - d) Kochi



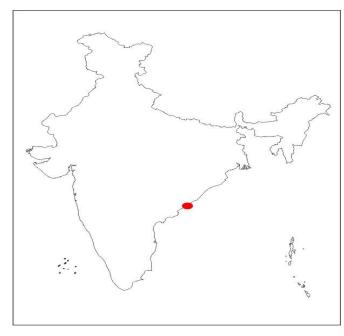
- 51. Name the port which marked in Indian map.
  - a) Chennai
  - b) Kolkatta
  - c) Vishakhapatanam
  - d) Kochi



- 52. Name the port which marked in Indian map.
  - a) Chennai
  - b) Kolkata
  - c) Vishakhapatanam
  - d) Kochi



- 53. Name the port which marked in Indian map.
  - a) Chennai
  - b) Kolkata
  - c) Vishakhapatnam
  - d) Kochi



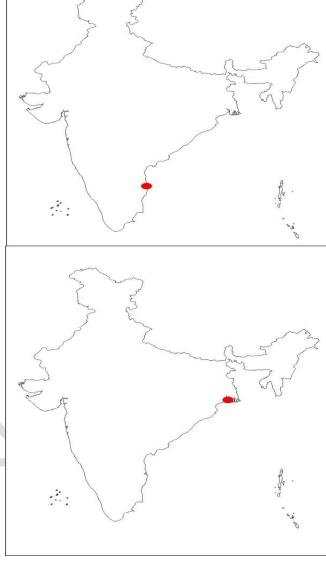
54. Name the port which marked in Indian map.

- a) Ennore
- b) Kolkata
- c) Haldia
- d) Mangalore

55. Name the port which marked in Indian map.

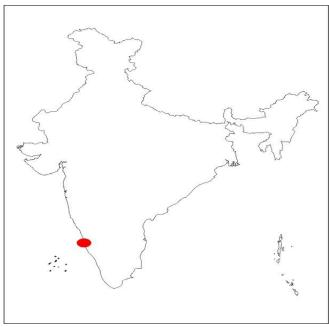


- b) Kolkata
- c) Haldia
- d) Mangalore



56. Name the port which marked in Indian map.

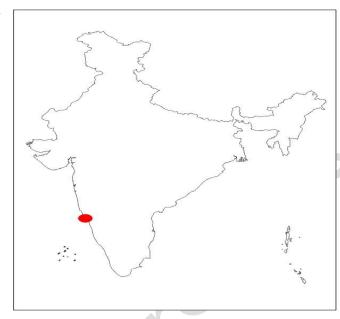
- a) Ennore
- b) Mumbai
- c) Kochi
- d) Mangalore




57. Name the port which marked in Indian map.



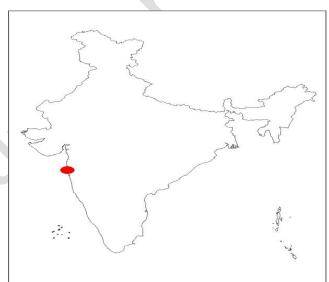
- b) Mumbai
- c) Kochi
- d) Navsheva



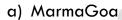
58. Name the port which marked in Indian map.



- b) Mumbai
- c) Kochi
- d) Mangalore



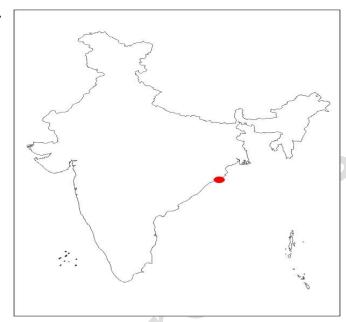
59. Name the port which marked in Indian map.



- b) Navsheva
- c) Kochi
- d) Mangalore



- 60. Name the port which marked in Indian map.
  - a) Kolkata
  - b) Paradeep
  - c) Vishakpatnam
  - d) Chennai



- 61. Name the port which marked in Indian map.
  - a) Tuticorin/Tutukudi
  - b) Paradeep
  - c) Vishakpatnam
  - d) Chennai

